

STATE ENVIRONMENTAL QUALITY REVIEW ACT NEGATIVE DECLARATION

NOTICE OF DETERMINATION OF NON-SIGNIFICANCE

Date: July 12, 2021

Lead Agency: Dormitory Authority of the State of New York

515 Broadway

Albany, New York 12207-2964

Applicant: Iona College

715 North Avenue

New Rochelle, New York 10801

(Westchester County)

This notice is issued pursuant to the State Environmental Quality Review Act ("SEQRA"), codified at Article 8 of the New York Environmental Conservation Law ("ECL"), and its implementing regulations, promulgated at Part 617 of Title 6 of the New York Codes, Rules and Regulations ("N.Y.C.R.R."), which collectively contain the requirements for the State Environmental Quality Review ("SEQR") process.

Dormitory Authority of the State of New York ("DASNY"), as lead agency, has determined that the Proposed Action described below would not have a significant adverse effect on the environment and a Draft Environmental Impact Statement ("DEIS") will not be prepared.

Title of Action: Iona College 2021 Financing

Campus Acquisition

(Independent Colleges and Universities Program)

SEQR Status: Unlisted Action – 6 *N.Y.C.R.R.* 617.2 (al)

Review Type: Coordinated Review

Description of Proposed Action and Proposed Project

The Dormitory Authority of the State of New York ("DASNY") has received a funding request from Iona College ("Iona" or the "College") for its *Campus Acquisition (2021 Financing)*. The Proposed Action would involve DASNY's authorization of the issuance of bonds to fund Iona College's acquisition of the former Concordia College campus in Bronxville (the "Proposed Project"). Iona plans to use the newly acquired Bronxville campus as an extension of its existing New Rochelle campus, as a traditional academic facility with extracurricular activities such as performing arts, club sports and varsity athletics.

The following tax parcels/addresses would be acquired:

- Parcel №. 7.J-1-1 (182 White Plains Road)
- Parcel №. 6-1-1 & 1.A (187 & 193 White Plains Road)
- Parcel №. 31-4-50 (200 White Plains Road)
- Parcel №. 31-2-50.A (18 Winslow Circle)
- Parcel №. 77-2-175 & 176 (10 Crawford Street)
- Parcel №. 77-2-177 (Rose Avenue west of Crawford Street)

The Proposed Action also includes the refunding of DASNY's Iona College Insured Revenue Bonds, Series 2012A and 2012B.

Location of Proposed Project

The former Concordia College campus is located at 171 White Plains Road, Bronxville, Westchester County, New York (the "Bronxville campus" or the "Project Site").

Description of the Institution

lona College, founded in 1940, has an enrollment of approximately 3,500 students studying in two component schools at the New Rochelle campus in Westchester County. The School of Arts & Science offers over 45 baccalaureate-level Bachelor of Arts ("BA"), Bachelor of Science ("BS") and Bachelor of Professional Studies ("BPS") programs and over 30 graduate-level Master's degree and certificate programs in a variety of traditional liberal arts, pre-professional and professional disciplines. Through major programs at the undergraduate and graduate levels, the College offers courses of study in the traditional liberal arts disciplines and in selected pre-professional and professional programs. The Arts & Science programs serve both traditional-age and returning-adult students. The Hagan School of Business offers programs for undergraduates, returning adults, Master's of Business Administration, Master's of Business Administration Plus, and Post Master's Certificate students.

Reasons Supporting This Determination

Overview. DASNY completed this environmental review in accordance with the procedures set forth in the *SEQRA*, codified at Article 8 of the New York *Environmental Conservation Law* ("ECL"), and its implementing regulations, promulgated at Part 617 of Title 6 of the *New York Codes, Rules and Regulations* ("N.Y.C.R.R."), which collectively contain the requirements for the *SEQR* process. The Proposed Project was reviewed following the procedures of the *State Environmental Quality Review* ("SEQR").

The Proposed Project was also reviewed in conformance with the *New York State Historic Preservation Act of 1980 ("SHPA")*, especially the implementing regulations of Section 14.09 of the *Parks, Recreation and Historic Preservation Law ("PRHPL")*, as well as with the requirements of the Memorandum of Understanding ("MOU"), dated March 18, 1998, between DASNY and the New York State Office of Parks, Recreation and Historic Preservation ("OPRHP").

Additionally, the Proposed Project was analyzed for consistency with the State of New York *Smart Growth Public Infrastructure Policy Act ("SGPIPA")*, Article 6 of the New York *ECL*, for a variety of policy areas related to land use and sustainable development. The *Smart Growth Impact Statement Assessment Form ("SGISAF")* is included with this determination.

Representatives of DASNY reviewed the *Short Environmental Assessment Form – Part 1* ("SEAF – Part 1"), dated May 24, 2021 (attached), and determined that the Proposed Project constitutes an Unlisted Action pursuant to 6 *N.Y.C.R.R.* 617.2(al) of the *SEQR* implementing regulations. On May 24, 2021, DASNY circulated a lead agency request letter, including the *SEAF – Part 1* as well as a *Distribution List of Involved Agencies and Interested Parties* to whom the lead agency letter was sent. There being no objection to DASNY assuming *SEQR* lead agency status, a coordinated review among the involved agencies was initiated.

DASNY representatives discussed the Proposed Project's environmental effects with representatives of the College, as well as representatives of the involved agencies. DASNY subsequently completed an evaluation of the magnitude and importance of project impacts, as detailed in the SEAF – Parts 2 and 3 (see attached). Based on the above, and the additional information set forth below, DASNY as lead agency has analyzed the relevant areas of environmental concern and determined that the Proposed Project would not have a significant adverse effect on the environment.

General Findings. Iona College plans to use the Bronxville campus as an extension of its existing New Rochelle campus, as a traditional academic facility with the ordinary complement of extracurricular activities such as performing arts, club sports and varsity athletics. The academic focus of the campus will be on health sciences, furthering Iona's strategic investments in this field as reflected in the successful launches of Iona's Occupational Therapy program in 2019 and Nursing program in 2020. These programs complement Iona's established health sciences programs in Communication Sciences and Disorders, Marriage and Family Therapy,

Mental Health Counseling, Psychology, School Psychology, Speech Communication, and Speech-Language Pathology and Audiology.

<u>SEQR</u>. DASNY's overall <u>SEQR</u> classification for the proposed financing is Unlisted. The refinancing of existing debt is a Type II action under <u>SEQR</u> as specifically designated by 6 N.Y.C.R.R. § 617.5(c)(29). Type II actions "have been determined not to have significant impact on the environment or are otherwise precluded from environmental review under Environmental Conservation Law, article 8." Therefore, no further <u>SEQR</u> determination or procedure is required for any component of the Proposed Project identified as Type II. The environmental review which follows focuses on the acquisition of the Bronxville campus, referred to hereafter as the "Proposed Project."

New York State Smart Growth Public Infrastructure Policy Act. DASNY's Smart Growth Advisory Committee reviewed the SGISAF that was prepared in accordance with the SGPIPA and found that, to the extent practicable, the Proposed Project would be consistent with and would be generally supportive of the smart growth criteria established by the legislation. The compatibility of the Proposed Project with the criteria of the SGPIPA, Article 6 of the ECL, is detailed in the attached SGISAF. In general, the Proposed Project would comply with the relevant State and local public policy initiatives that guide development within the project area.

<u>Summary</u>. DASNY has reviewed the Proposed Project using criteria provided in Part 617.7 of SEQRA and has determined that:

- there will be no substantial adverse change in existing air quality, ground or surface water quality or quantity, traffic or noise levels; no substantial increase in solid waste production; and no substantial increase in potential for erosion, flooding, leaching or drainage problems;
- (ii) there will be no removal or destruction of large quantities of vegetation or fauna; no substantial interference with the movement of any resident or migratory fish or wildlife species; no impacts on a significant habitat area; no substantial adverse impacts on a threatened or endangered species of animal or plant, or the habitat of such a species; or other significant adverse impacts to natural resources;
- (iii) there will be no impairment of the environmental characteristics of a Critical Environmental Area as designated pursuant to subdivision 617.14(g) of this Part:
- (iv) there will be no creation of a material conflict with a community's current plans or goals as officially approved or adopted;
- there will be no impairment of the character or quality of important historical, archeological, architectural, or aesthetic resources or of existing community or neighborhood character;
- (vi) there will be no major change in the use of either the quantity or type of energy;
- (vii) there will be no creation of a hazard to human health;

¹ 6 N.Y.C.R.R. § 617.5(a).

- (viii) there will be no substantial change in the use, or intensity of use, of land including agricultural, open space or recreational resources, or in its capacity to support existing uses;
- (ix) there will be no encouraging or attracting of a large number of people to a place or places for more than a few days, compared to the number of people who would come to such place absent the action;
- (x) there will be no creation of a material demand for other actions that would result in one of the above consequences;
- (xi) there will be no changes in two or more elements of the environment, no one of which has a significant impact on the environment, but when considered together result in a substantial adverse impact on the environment;
- (xii) there will not be two or more related actions undertaken, funded or approved by an agency, none of which has or would have a significant impact on the environment, but when considered cumulatively would meet one or more of the criteria in this subdivision; and
- (xiii) there will be no other significant adverse environmental impacts.

Based on the above, and the additional information contained herein, DASNY, as lead agency, analyzed the relevant areas of environmental concern and determined that the Proposed Project would not have a significant adverse impact on the environment and a Draft Environmental Impact Statement will not be prepared.

For Further Information:

Contact Person: Robert S. Derico, R.A.

Director

Office of Environmental Affairs

Address: DASNY

515 Broadway

Albany, New York 12207-2964

Telephone: (518) 257-3214

Email: rderico@dasny.org

Short Environmental Assessment Form Part 1 - Project Information

Instructions for Completing

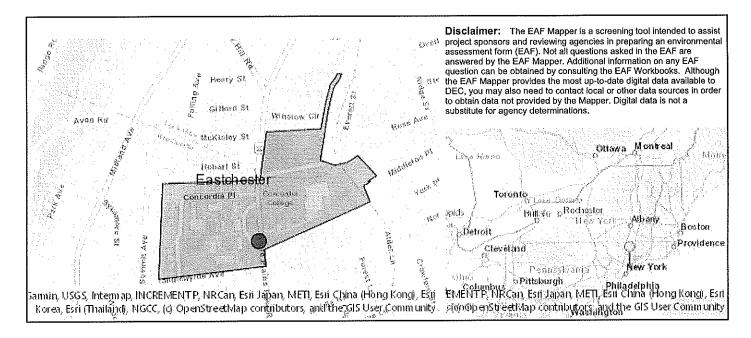
Part 1 – Project Information. The applicant or project sponsor is responsible for the completion of Part 1. Responses become part of the application for approval or funding, are subject to public review, and may be subject to further verification. Complete Part 1 based on information currently available. If additional research or investigation would be needed to fully respond to any item, please answer as thoroughly as possible based on current information.

Complete all items in Part 1. You may also provide any additional information which you believe will be needed by or useful to the lead agency; attach additional pages as necessary to supplement any item.

Part 1 – Project and Sponsor Information		
lona College 2021 Financing		
Name of Action or Project:		
Acquisition of Concordia College Campus		
Project Location (describe, and attach a location map):		
171 White Plains Road, Bronxville, Westchester County, New York		
Brief Description of Proposed Action:		
DASNY has received a funding request from lona College for its Concordia College campus a involve DASNY's authorization of the issuance of bonds to fund lona College's acquisition of tuse the campus as a traditional academic facility with extracurricular activities such as perform	he Concordia College campu	s in Bronxville. Iona plans to
The following tax parcels/addresses would be acquired:		
7.J-1-1 (182 White Plains Road); 6-1-1 & 1.A (187 & 193 White Plains Road); 31-4-50 (200 W 77-2-175 & 176 (10 Crawford Street); 77-2-177 (Rose Avenue west of Crawford Street).	hite Plains Road); 31-2-50.A	(18 Winslow Circle);
The Proposed Action also includes the refunding of DASNY's Iona College Insured Revenue	Bonds, Series 2012A.	
Name of Applicant or Sponsor:	Telephone: 914.633.2468	3
Anne Marie Schettini-Lynch, Senior Vice President for Finance and Administration	E-Mail: aschettinitynch@i	iona.edu
Address:		
Iona College, 715 North Avenue		-
City/PO: State: Zip Code:		
New Rochelle New York 10801		
1. Does the proposed action only involve the legislative adoption of a plan, local law, ordinance, administrative rule, or regulation?		
If Yes, attach a narrative description of the intent of the proposed action and the environmental resources that may be affected in the municipality and proceed to Part 2. If no, continue to question 2.		
2. Does the proposed action require a permit, approval or funding from any other government Agency? NO If Yes, list agency(s) name and permit or approval: NYS Attorney General Office/Charities Bureau		
3. a. Total acreage of the site of the proposed action?	27.216 acres	
b. Total acreage to be physically disturbed?	0.0 acres	
c. Total acreage (project site and any contiguous properties) owned or controlled by the applicant or project sponsor?	0.0 acres	
4. Check all land uses that occur on, are adjoining or near the proposed action:		
5. Urban Rural (non-agriculture) Industrial Commercia	al 🔽 Residential (subur	ban)
☐ Forest ☐ Agriculture ☐ Aquatic ☑ Other(Spec	cify): college campus	
Parkland		

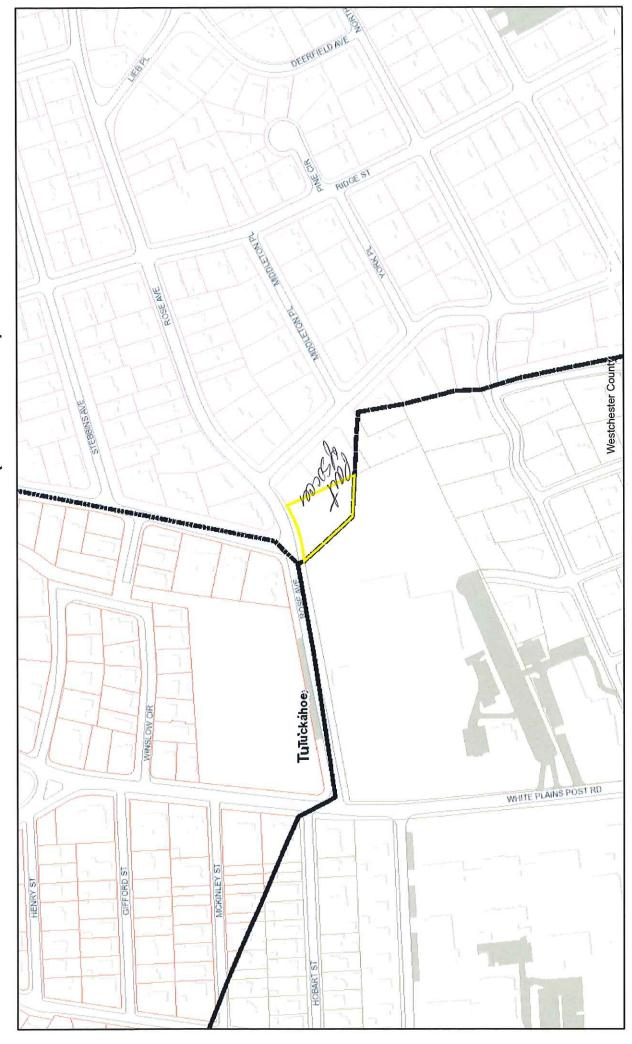
5.	5. Is the proposed action,		NO	YES	N/A
	a. A permitted use under the zoning regulations?			$\overline{\mathbf{V}}$	
	b. Consistent with the adopted comprehensive plan?			$\overline{\mathbf{V}}$	
				NO	YES
6.	6. Is the proposed action consistent with the predominant character of the	e existing built or natural landscape?			√
7.	7. Is the site of the proposed action located in, or does it adjoin, a state li	sted Critical Environmental Area?		NO	YES
IfY	If Yes, identify:			\searrow	
8.	8. a. Will the proposed action result in a substantial increase in traffic a	bove present levels?		NO	YES
	b. Are public transportation services available at or near the site of	the proposed action?			
	c. Are any pedestrian accommodations or bicycle routes available caction?	on or near the site of the proposed			V
9.		ements?		NO	YES
Ift	If the proposed action will exceed requirements, describe design features a	nd technologies:			
acqı	acquisition only; no change over existing conditions				V
10.	10. Will the proposed action connect to an existing public/private water so	upply?	<u> </u>	NO	YES
acqı	If No, describe method for providing potable water:acquisition only; no change over existing conditions				✓
11.	11. Will the proposed action connect to existing wastewater utilities?			NO	YES
acqı	If No, describe method for providing wastewater treatment:acquisition only; no change over existing conditions				✓
12.	12. a. Does the project site contain, or is it substantially contiguous to, a b	uilding, archaeological site, or distric	t	NO	YES
Co	which is listed on the National or State Register of Historic Places, or that Commissioner of the NYS Office of Parks, Recreation and Historic Preser State Register of Historic Places?	has been defermined by the vation to be eligible for listing on the	;	✓	
arc	b. Is the project site, or any portion of it, located in or adjacent to an archaeological sites on the NY State Historic Preservation Office (SHPO)	archaeological site inventory?		V	
13.	 a. Does any portion of the site of the proposed action, or lands adjoi wetlands or other waterbodies regulated by a federal, state or local ag 			NO V	YES
	b. Would the proposed action physically alter, or encroach into, any	existing wetland or waterbody?		7	
If'	If Yes, identify the wetland or waterbody and extent of alterations in square	re feet or acres:			

14. Identify the typical habitat types that occur on, or are likely to be found on the project site. Check all that apply:	**	
Shoreline Forest Agricultural/grasslands Early mid-successional		
☐ Wetland ☐ Urban ☑ Suburban		
15. Does the site of the proposed action contain any species of animal, or associated habitats, listed by the State or	NO	YES
Federal government as threatened or endangered?	V	
16. Is the project site located in the 100-year flood plan?	NO	YES
	V	
17. Will the proposed action create storm water discharge, either from point or non-point sources?	NO	YES
If Yes,	✓	
a. Will storm water discharges flow to adjacent properties?		
b. Will storm water discharges be directed to established conveyance systems (runoff and storm drains)?		
If Yes, briefly describe:		
acquisition only; no change over existing conditions		
	516	
18. Does the proposed action include construction or other activities that would result in the impoundment of water	NO	YES
or other liquids (e.g., retention pond, waste lagoon, dam)? If Yes, explain the purpose and size of the impoundment:		
11 Too, explain the purpose and size of the impositioning	✓	
19. Has the site of the proposed action or an adjoining property been the location of an active or closed solid waste	NO	YES
management facility? If Yes, describe:		
	✓	
20. Has the site of the proposed action or an adjoining property been the subject of remediation (ongoing or	NO	YES
completed) for hazardous waste? If Yes, describe:		
The Kings Electronics site (40 Marbledale Road, Tuckahoe) (approx. 1 mile north) is participating in the NYSDEC Voluntary		✓
Cleanup program. Several spills and oil tanks identified on or around the property noted as moderate to low potential for impact.		
I CERTIFY THAT THE INFORMATION PROVIDED ABOVE IS TRUE AND ACCURATE TO THE BE MY KNOWLEDGE	ST OF	
Applicant/sponser/name: Anne Marie Schettini-Lynch Date: 5-24-	21	
Signature:	on	



Part 1 / Question 7 [Critical Environmental Area]	No
Part 1 / Question 12a [National or State Register of Historic Places or State Eligible Sites]	No
Part 1 / Question 12b [Archeological Sites]	No
Part 1 / Question 13a [Wetlands or Other Regulated Waterbodies]	No
Part 1 / Question 15 [Threatened or Endangered Animal]	No
Part 1 / Question 16 [100 Year Flood Plain]	No
Part 1 / Question 20 [Remediation Site]	Yes


KUSE AVE. IU: 11./2/11/1 (Eastcnester



May 20, 2021

Tax parcel data was provided by local municipality. This map is generated as a public service to Westchester County residents for general information and planning purposes only, and should not be relied upon as a sole informational source. The County of Westchester hereby disclaims any liability from the use of this GIS mapping system by any person or entity. Tax parcel boundaries represent approximate property line location and should NOT be interpreted as or used in lieu of a survey or property boundary description. Property descriptions must be obtained from surveys or deeds. For more information please contact local municipality assessor's office.





Project:
Date:

Short Environmental Assessment Form Part 2 - Impact Assessment

Part 2 is to be completed by the Lead Agency.

Answer all of the following questions in Part 2 using the information contained in Part 1 and other materials submitted by the project sponsor or otherwise available to the reviewer. When answering the questions the reviewer should be guided by the concept "Have my responses been reasonable considering the scale and context of the proposed action?"

		No, or small impact may occur	Moderate to large impact may occur
1.	Will the proposed action create a material conflict with an adopted land use plan or zoning regulations?		
2.	Will the proposed action result in a change in the use or intensity of use of land?		
3.	Will the proposed action impair the character or quality of the existing community?		
4.	Will the proposed action have an impact on the environmental characteristics that caused the establishment of a Critical Environmental Area (CEA)?		
5.	Will the proposed action result in an adverse change in the existing level of traffic or affect existing infrastructure for mass transit, biking or walkway?		
6.	Will the proposed action cause an increase in the use of energy and it fails to incorporate reasonably available energy conservation or renewable energy opportunities?		
7.	Will the proposed action impact existing: a. public / private water supplies?		
	b. public / private wastewater treatment utilities?		
8.	Will the proposed action impair the character or quality of important historic, archaeological, architectural or aesthetic resources?		
9.	Will the proposed action result in an adverse change to natural resources (e.g., wetlands, waterbodies, groundwater, air quality, flora and fauna)?		
10.	Will the proposed action result in an increase in the potential for erosion, flooding or drainage problems?		
11.	Will the proposed action create a hazard to environmental resources or human health?		

Agency Use Only [If applicable]
Project:
Date:

Short Environmental Assessment Form Part 3 Determination of Significance

For every question in Part 2 that was answered "moderate to large impact may occur", or if there is a need to explain why a particular element of the proposed action may or will not result in a significant adverse environmental impact, please complete Part 3. Part 3 should, in sufficient detail, identify the impact, including any measures or design elements that have been included by the project sponsor to avoid or reduce impacts. Part 3 should also explain how the lead agency determined that the impact may or will not be significant. Each potential impact should be assessed considering its setting, probability of occurring, duration, irreversibility, geographic scope and magnitude. Also consider the potential for short-term, long-term and cumulative impacts.

that the proposed action may result in one or more pote environmental impact statement is required.	rmation and analysis above, and any supporting documentation,
Name of Lead Agency	Date
Print or Type Name of Responsible Officer in Lead Agency Signature of Responsible Officer in Lead Agency	Title of Responsible Officer Mathia Carle Signature of Preparer (if different from Responsible Officer)

SEQR Short Environmental Assessment Form Part 3 (continued) lona College 2021 Financing *Campus Acquisition* Independent Colleges and Universities Program

DASNY has reviewed the Proposed Project using criteria provided in Part 617.7 of SEQRA and has determined that:

- there will be no substantial adverse change in existing air quality, ground or surface water quality or quantity, traffic or noise levels; no substantial increase in solid waste production; and no substantial increase in potential for erosion, flooding, leaching or drainage problems;
- (ii) there will be no removal or destruction of large quantities of vegetation or fauna; no substantial interference with the movement of any resident or migratory fish or wildlife species; no impacts on a significant habitat area; no substantial adverse impacts on a threatened or endangered species of animal or plant, or the habitat of such a species; or other significant adverse impacts to natural resources;
- (iii) there will be no impairment of the environmental characteristics of a Critical Environmental Area as designated pursuant to subdivision 617.14(g) of this Part;
- (iv) there will be no creation of a material conflict with a community's current plans or goals as officially approved or adopted;
- (v) there will be no impairment of the character or quality of important historical, archeological, architectural, or aesthetic resources or of existing community or neighborhood character;
- (vi) there will be no major change in the use of either the quantity or type of energy;
- (vii) there will be no creation of a hazard to human health;
- (viii) there will be no substantial change in the use, or intensity of use, of land including agricultural, open space or recreational resources, or in its capacity to support existing uses;
- (ix) there will be no encouraging or attracting of a large number of people to a place or places for more than a few days, compared to the number of people who would come to such place absent the action;
- (x) there will be no creation of a material demand for other actions that would result in one of the above consequences;
- (xi) there will be no changes in two or more elements of the environment, no one of which has a significant impact on the environment, but when considered together result in a substantial adverse impact on the environment;
- (xii) there will not be two or more related actions undertaken, funded or approved by an agency, none of which has or would have a significant impact on the environment, but when considered cumulatively would meet one or more of the criteria in this subdivision; and
- (xiii) there will be no other significant adverse environmental impacts.

Based on the above, and the additional information contained herein, DASNY, as lead agency, analyzed the relevant areas of environmental concern and determined that the Proposed Project would not have a significant adverse impact on the environment and a Draft Environmental Impact Statement will not be prepared.



July 12, 2021

Date:

SMART GROWTH IMPACT STATEMENT ASSESSMENT FORM

Project Number:

N/A

Pro Pro	oject Applicant: oject Name: ogram: oject Location: mpleted by:	Iona College Campus Acquisition Independent Colleges and Universities 171 White Plains Road, Bronxville, Westchester County Matthew A. Stanley, AICP, Office of Environmental Affairs
Do to o	rmitory Authority o determine whether t ("SSGPIPA"), A	mpact Statement Assessment Form ("SGISAF") is a tool to assist the applicant and the fithe State of New York's ("DASNY's") Smart Growth Advisory Committee in deliberations a project is consistent with the New York State Smart Growth Public Infrastructure Policy ticle 6 of the New York State Environmental Conservation Law ("ECL"). Not all any be relevant or applicable to all projects.
F	Proposed Action: A	osed Action and Proposed Project: Acquisition of the expenditure DASNY bond proceeds for the Proposed Project. Acquisition of the former Concordia College campus in Bronxville.
	•	et Assessment: Have any other entities issued a Smart Growth Impact Statement o this project? (If so, attach same). Yes No
1.		advance or otherwise involve the use of, maintain, or improve existing infrastructure? scribe: Yes No Not Relevant
2.	Check all that app A city or a villa Within the bou Area of conce limited to: see Central bu Main stree Downtown Brownfield Downtown (https://ww Transit-orie	indaries of a generally-recognized college, university, hospital or nursing-home campus intrated and mixed land use that serves as a center for various activities including, but not to below siness districts (i.e., commercial or geographic heart of a city, downtown or "city center) its (i.e., primary retail street of a village, town, or small city) areas (i.e., city's core, center or central business district) opportunity areas (https://www.dos.ny.gov/opd/programs/brownFieldOpp/index.html) areas of Local Waterfront Revitalization Programs ("LWRPs") ("LWRP
3.	clearly-defined bo regional compreh	ated adjacent to municipal centers (please see characteristics in question 2, above) with rders, in an area designated for concentrated development in the future by a municipal or ensive plan that exhibits strong land use, transportation, infrastructure and economic existing municipal center? Check one and describe: \square Yes \square No \boxtimes Not Relevant
4.		ted in an area designated by a municipal or comprehensive plan, and appropriately zoned, pal center? Check one and describe: \square Yes \square No \boxtimes Not Relevant

https://www.nysenate.gov/legislation/laws/ENV/A6
 DASNY interprets the term "municipal centers" to include existing, developed institutional campuses such as universities, colleges and hospitals.

5.	Is the project located wholly or partially in a developed area or an area designated for concentrated infill development in accordance with a municipally-approved comprehensive land use plan, a local waterfront revitalization plan, brownfield opportunity area plan or other development plan? Check one and describe: Yes No Not Relevant
6.	Does the project preserve and enhance the state's resources, including agricultural lands, forests, surface and groundwater, air quality, recreation and open space, scenic areas, and/or significant historic and archeological resources? Check one and describe: \boxtimes Yes \square No \square Not Relevant
7.	Does the project foster mixed land uses and compact development, downtown revitalization, brownfield redevelopment, the enhancement of beauty in public spaces, the diversity and affordability of housing in proximity to places of employment, recreation and commercial development and/or the integration of all income and age groups? Check one and describe: \boxtimes Yes \square No \square Not Relevant
8.	Does the project provide mobility through transportation choices, including improved public transportation and reduced automobile dependency? Check one and describe: \boxtimes Yes \square No \square Not Relevant
9.	Does the project demonstrate coordination among state, regional, and local planning and governmental officials? Check one and describe: \boxtimes Yes \square No \square Not Relevant
10.	Does the project involve community-based planning and collaboration? Check one and describe: ⊠ Yes □ No □ Not Relevant
11.	Is the project consistent with local building and land use codes? Check one and describe: Yes □ No □ Not Relevant
12.	Does the project promote sustainability by strengthening existing and creating new communities which reduce greenhouse gas emissions and do not compromise the needs of future generations? Check one and describe: \boxtimes Yes \square No \square Not Relevant
13.	During the development of the project, was there broad-based public involvement?⁴ Check one and describe: ⊠ Yes □ No □ Not Relevant
14.	Does the Recipient have an ongoing governance structure to sustain the implementation of community planning? Check one and describe: ⊠ Yes □ No □ Not Relevant
15.	Does the project mitigate future physical climate risk due to sea level rise, and/or storm surges and/or flooding, based on available data predicting the likelihood of future extreme weather events, including hazard risk analysis data if applicable? Check one and describe: ☐ Yes ☐ No ☒ Not Relevant

³ Demonstration may include *State Environmental Quality Review ["SEQR"]* coordination with involved and interested agencies, district formation, agreements between involved parties, letters of support, State Pollutant Discharge Elimination System ["SPDES"] permit issuance/revision notices, etc.

⁴ Documentation may include *SEQR* coordination with involved and interested agencies, SPDES permit issuance/revision notice, approval of Bond Resolution, formation of district, evidence of public hearings, *Environmental Notice Bulletin ["ENB"]* or other published notices, letters of support, etc.

DA:	DASNY has reviewed the available information regarding this project and finds:			
	The project was developed in general consistency with the relevant Smart Growth Criteria. The project was not developed in general consistency with the relevant Smart Growth Criteria. It was impracticable to develop this project in a manner consistent with the relevant Smart Growth Criteria for the following reasons:			
AT7	TESTATION TESTATION			
exte	resident of DASNY/designee of the President of DASNY, hereby attest that the Proposed Project, to the ent practicable, meets the relevant criteria set forth above and that to the extent that it is not practical to meet relevant criterion, for the reasons given above. July 12, 2021 July 12, 2021			
Sig	nature/Date			
	pert S. Derico, R.A., Director, Office of Environmental Affairs nt Name and Title			